Program Name CalFresh

Program Name	Total Number of Aided Individuals	Total Number of Aided Cases (Households)
CalFresh	65,478	46,624

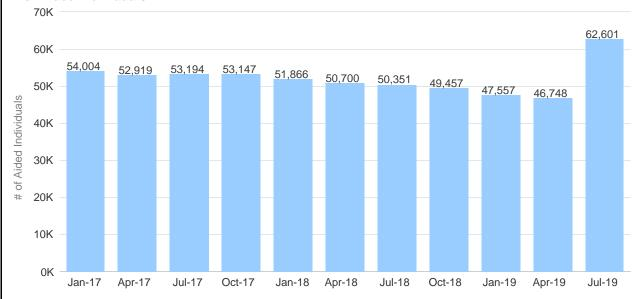
Program: CalFresh

Data Source: CalWIN System as of Oct-2019 San Francisco Human Services Agency Planning Unit

Aided Individual Trend Over Time

Caseload data in recent months are impacted by retroactive changes and are excluded from this trend analysis. Monthly counts are subject to change over time due to case revisions.

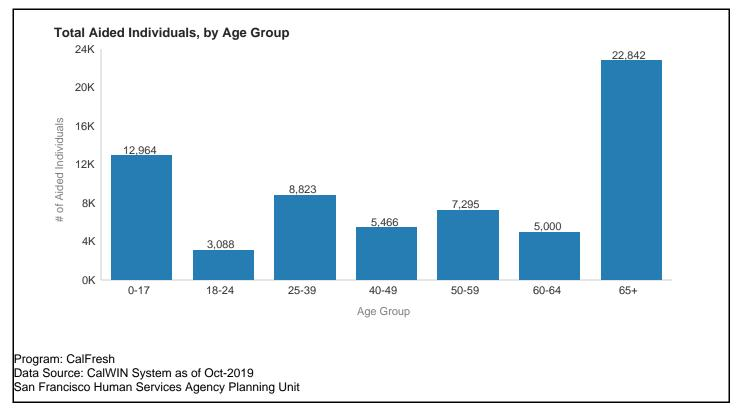
of Aided Individuals

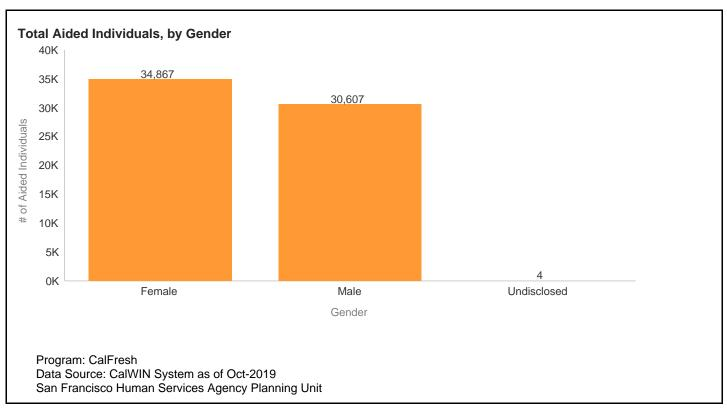


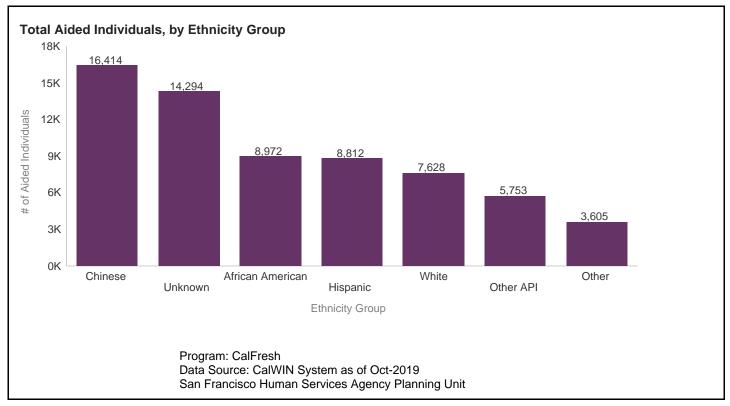
Program: CalFresh

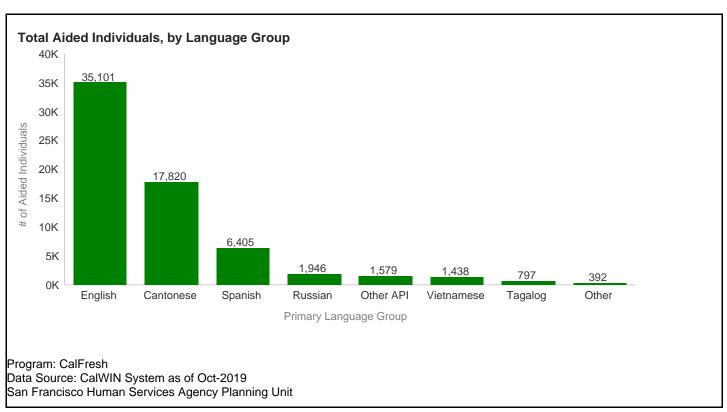
Data Source: CalWIN System as of Oct-2019

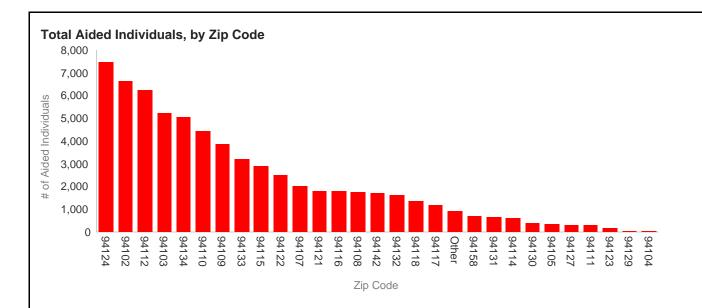
San Francisco Human Services Agency Planning Unit











Zip Code	San Francisco Neighborhood	# of Aided Individuals
94124	Bayview/Hunters Point	7,443
94102	Hayes Valley/Civic Center/Tenderloin	6,632
94112	Ingleside/Excelsior	6,256
94103	South of Market	5,233
94134	Visitacion Valley	5,036
94110	Mission District/Bernal Heights	4,461
94109	Polk/Russian Hill/Nob Hill	3,851
94133	North Beach	3,199
94115	Western Addition/Japantown	2,890
94122	Sunset	2,498
94107	Potrero Hill/SOMA	2,046
94121	Outer Richmond	1,825
94116	Sunset/Parkside/Forest Hill	1,806
94108	Chinatown	1,750
94142	General Delivery	1,724
94132	Lake Merced/Lakeside	1,655
94118	Inner Richmond	1,373
94117	Haight-Ashbury	1,195
Other	Other	936
94158	Mission Bay	702
94131	Twin Peaks/Glen Park	667
94114	Castro/Noe Valley	623
94130	Treasure Island	390
94105	Rincon Hill	347
94127	St. Francis Wood/Miraloma/West Portal	313
94111	Embarcadero	307
94123	Marina/Cow Hollow	203
94129	Presidio	60
94104	Financial District	57
Grand Total		65,478

Program: CalFresh Data Source: CalWIN System as of Oct-2019 San Francisco Human Services Agency Planning Unit